Mapping how wild bees use Maine's landscape

Brianne Du Clos

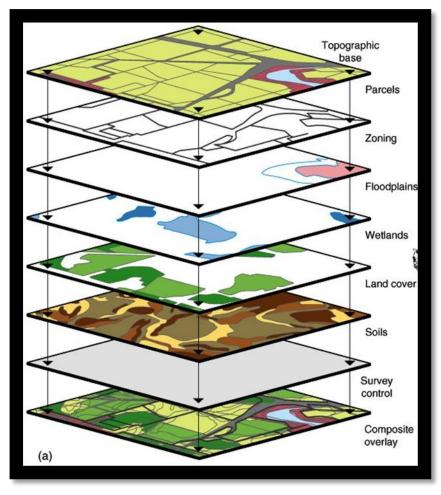
PhD Candidate, Ecology and Environmental Sciences

University of Maine

Orono, ME

Bee landscape ecology





What do bees need in their landscape?

Food: pollen and nectar

Habitat: open soil, dead logs and twigs

Within their flight limit

Bee flight limit

Colletes inaequalis
Max flight limit: 1096 yd



Osmia inspergens Max flight limit: 495 yd



Lasioglossum leucomomum
Max flight limit: 31 yd





What makes good bee habitat?

- Lots of sun
- Some shade
- Some water





- Woody flowering shrubs
- Well-drained soils

Some types of land are better than others!



Photos via Wikimedia Commons

Put it on a map: Land cover type



+ suitability values

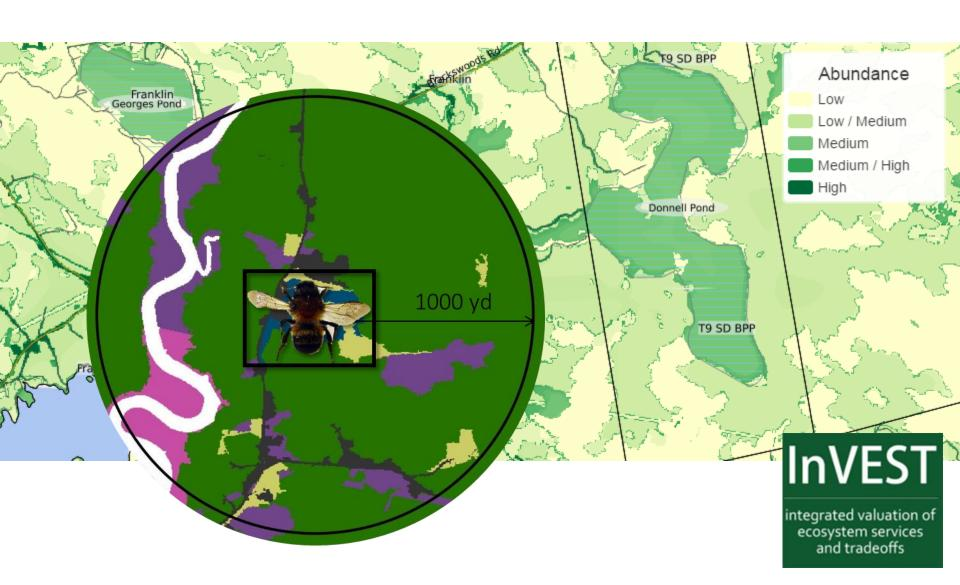
Table 3. Average (± standard deviation) scaled landcover suitability values assigned through expert opinion.

Landcover	Ground nesting	Cavity nesting	Spring forage	Early Summer forage	Late Summer forage
Deciduous/mixed forest, edge	0.9(0.17)	1.0(0.19)	0.9(0.24)	0.9(0.24)	1.0(0.22)
Developed/other	0.9(0.25)	0.6(0.30)	1.0(0.27)	0.9(0.26)	1.0(0.22)
Coniferous forest	0.5(0.23)	0.6(0.28)	0.1(0.24)	0.1(0.21)	0.1(0.29)
Deciduous forest/mixed forest	0.6(0.21)	0.9(0.22)	0.7(0.21)	0.5(0.29)	0.4(0.18)
Emergent wetlands/scrub-shrub	0.2(0.14)	0.4(0.24)	0.7(0.22)	0.6(0.25)	0.6(0.20)
Wetlands/water	0.1(0)	0.1(0.05)	0.3(0.20)	0.2(0.16)	0.5(0.18)
Agriculture/field	0.7(0.29)	0.2(0.18)	0.9(0.31)	0.7(0.27)	0.9(0.33)
Blueberries	1.0(0.25)	0.4(0.26)	0.4(0.29)	1.0(0.28)	0.5(0.26)



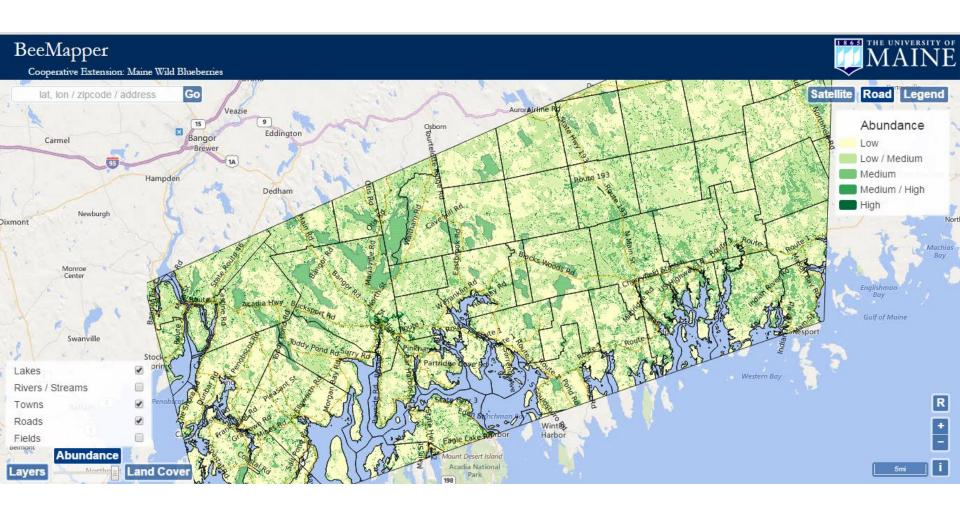
+ wild bee life history characteristics

= predicted wild bee abundance



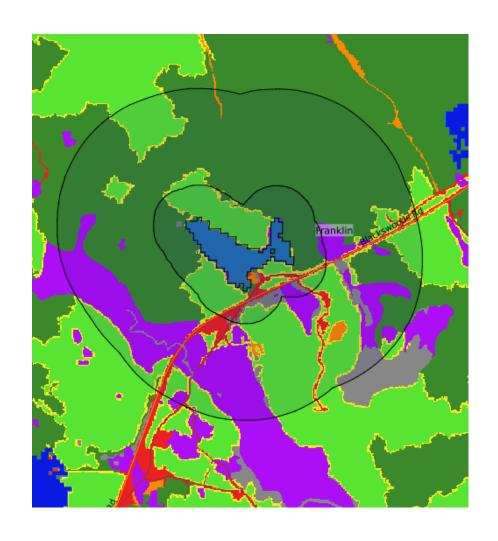
BeeMapper

- Aim: to help growers assess wild bee habitat around their wild blueberry fields
- Target audience: Maine wild blueberry growers
- Features:
 - Maps
 - Land cover
 - Predicted wild bee abundance
 - Navigational aids
 - User's guide
 - Links for further reading

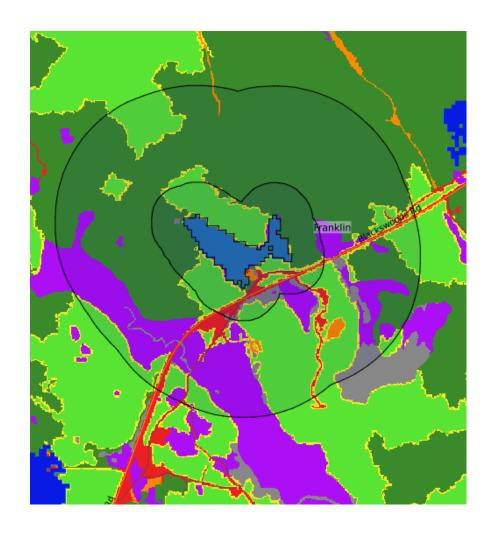


 Strategically place honey bee hives





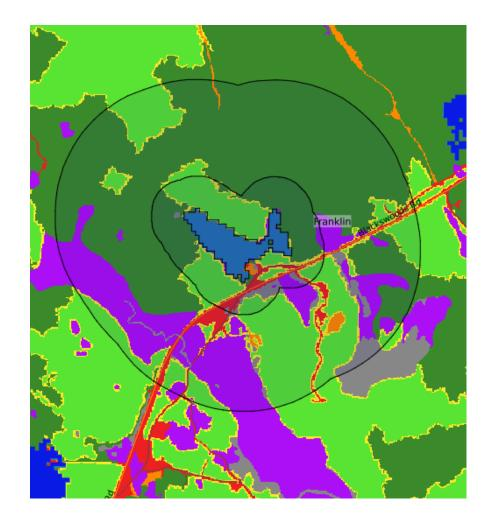
- Strategically place honey bee hives
- Determine existing lands for conservation



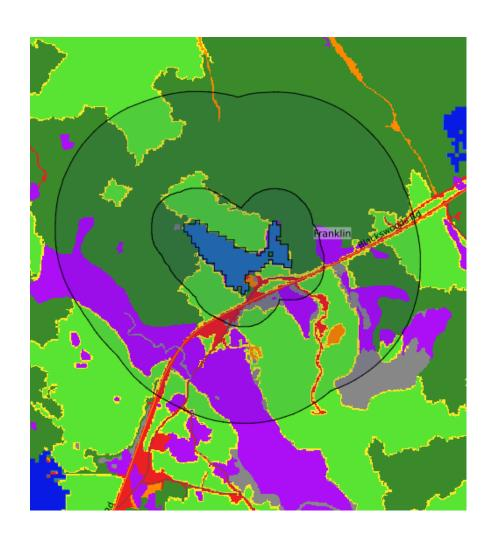


- Strategically place honey bee hives
- Determine existing lands for conservation
- Find potential sites for pollinator plantings





- Strategically place honey bee hives
- Determine existing lands for conservation
- Find potential sites for pollinator plantings
- Targeted to growers, but can be used by everyone



Making the maps better

- Expert opinion varies widely
- Summer 2015 bee survey—sites in each land cover type
- Sample throughout the summer



Acknowledgments

- Research Team:
 - Samuel Hanes
 - Cyndy Loftin
 - Frank Drummond
 - Aaron Hoshide
- Graduate students:
 - Shannon Chapin Groff
 - Kourtney Collum
- Technical support:
 - Andrei Strukov
 - Rob Powell
 - Nate Swan









